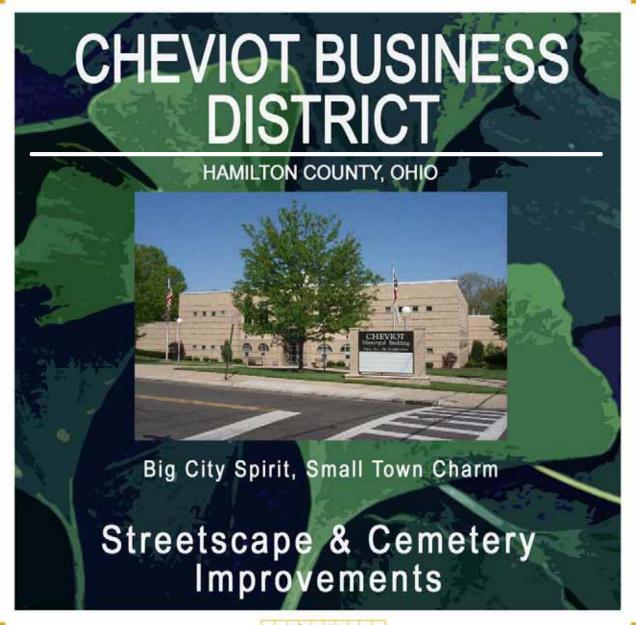
FINAL PLAN











PLANNING

URBAN DESIGN

LAND PLANNING

LANDSCAPE ARCHITECTURE

City of Cheviot Streetscape Master Plan & Historic Cheviot Cemetery Renovation Plan

Introduction

The Cheviot Westwood Civic Association (CWCA) was founded in 1925 under the name of the Cheviot Westwood Business Association. It has long served both communities with efforts to improve livability. Following the inaugural WestFest in 2002, the group changed its name to the Cheviot Westwood Civic Association. It has promoted many civic events, programs and advanced the revitalization and improvements to Cheviot's and Westwood Businesses and Neighborhoods. In partnership with the City of Cheviot, the CWCA has initiated this streetscape and cemetery improvement project to further goals and recommendations that have come forth through several years of goal setting and planning conducted with Cheviot citizens, the CWCA, the HCRPC and City staff. Key goals from that process included the physical revitalization of the district housing improvements, infrastructure, and traffic/signalization improvements.

The Cheviot Streetscape and Cheviot Pioneer Cemetery Renovation Plan sets forth the design and details for the improvement and revitalization of the traditional business district, historic cemetery and surrounding business areas. This plan will establish a long-term framework for improvements to the street corridors, gateways, and furnishings for Cheviot. It recommends a family of signs, banners, hanging baskets, benches, and waste receptacles for Cheviot. These will provide an attractive and inviting setting to complement the business districts historic character. The renovation of the Pioneer Cemetery is also a key element in the traditional business district along Harrison Avenue. It is situated in the heart of the business district and provides a central green space that all see daily.

Cheviot Streetscape

The streetscape plan proposes lighting of the sidewalks and roadways in the traditional business district, at intersections and crosswalks with functional, cost effective and attractive lighting. Post top lights on period cast poles will supplement overhead streetlights. It also proposes paved crosswalks, to improve pedestrian safety while enhancing the walkways of the business district. The plan proposes site furnishings, which include; trashcans, benches, signage, planters and historical markers compatible with local architecture while maintaining the "Main Street" feel of Cheviot. It also proposes additional greenery to soften the area, including precast/dish planters and street trees, where possible. The plan proposes distinctive sidewalk design, including tinted or patterned concrete, and accent pavers edging. The plan proposes improved street name signage within the 4 districts to help identify Cheviot streets from surrounding areas. The plan proposes gateways to identify City boundaries and Traditional business district gateways s to the older business area.

Cheviot Cemetery

These proposed cemetery improvements will enhance the traditional business district streetscape and create physical improvements that will make the cemetery more maintainable and potentially add intermit capacity for cremains. The design enhances the park-like setting and includes walkways, attractive fencing, landscaping, lighting, site furnishings, improved entrances with gates, historical markers which highlight

2043 Madison Road Cincinnati Ohio 45208 (513) 321-2796 Fax (513) 321-3605



founding families of Cheviot, all that are buried in the Pioneer Cemetery and historical marker which recalls the lost cemetery that once existed across Harrison Avenue. If determined that the reopening of the cemetery is financially possible, several options for cremains interment are proposed. Three section of columbarium wall are proposed with a potential capacity of 342 niches, double depth or 684 interments. Two arbor column niches are proposed with a potential capacity of 96 niches. Garden Niches in lawn areas are possible with 100-200 niche plots along the west site. The total addition capacity is approximately 538 to 1076 cremain spaces. This will go through a more detailed analysis with City staff and potential funding partners with several local funeral home directors. Existing headstones will be conserved and maintained. A new maintainable landscape will be installed.

Implementation

The CWCA & City of Cheviot have numerous funding strategies / options available to them. They have \$10,000 from a 2008 Block Grant, with another \$20,000 coming available in 2011. They have two signed JEDD agreements (Legacy Place & Tri-Health) with Green Township, which will be a future source of income. There is the potential for further investment from The Cheviot Westwood Community Association (CWCA), local businesses and foundations. There is also the potential to partner with local funeral homes and reopen Cheviot Cemetery for the storage of cremains. It is recommended that they apply in early 2009 for a \$500,000 OKI Transportation Enhancement Grant since it is expected to take two to three for approvals. It is further recommended that they become a Certified Local Government, and strive to be a member of Tree City USA.

Conclusion

The recommendations of the CWCA & City of Cheviot and prioritization of these proposed improvements would provide a foundation for capital improvements related to streetscapes and cemetery. Once adopted by CWCA and the City of Cheviot this master plan and cost information will provide a basis for funding these improvements.

HAMILTON COUNTY, OHIO

Recognition Page

2008 Cheviot Westwood Civic Association (CWCA)

President - Peggy Sullivan

Vice-President - Bonnie Perrino

Secretery - Chris Baker

Treasurer – Mindy Sweeney

Trustee - Kevin Burnett

Trustee - Deb Munstock

Trustee - Marilyn Holt

Trustee – Pete Rebold

Trustee - Troy Borgmann

Trustee - Jim Morganroth

Trustee - Ryan Zech

2008 City Administration

Mayor - The Honorable Samuel D. Keller

Safety Service Director – Steven O. Neal

Fire Chief - Donald Clark

Police Chief - David W. Voss

Public Safety Superintendent - Tom Braun

Law Director - Mark G. Waters

Auditor - Theresa Ciolino-Klein

Assistant Auditor – Patty Henry

City Treasurer - Paul Dorenkemper

Tax Commissioner – Gregory M. Nolan

Clerk of Courts - Susan Morganroth

Building Commissioner – Bill Spurling

Building Inspector – Fred Brown

2008 Cheviot City Council

President of Council – Deborah M. McKinney

1st Ward – Ryan T. Zech

2nd Ward – James J. Babey

3rd Ward – James F. Sunderhaus

4th Ward - Gregory J. Stautberg

At-Large – Steven L. Braun

At-Large – Dennis T. Dinkelacker

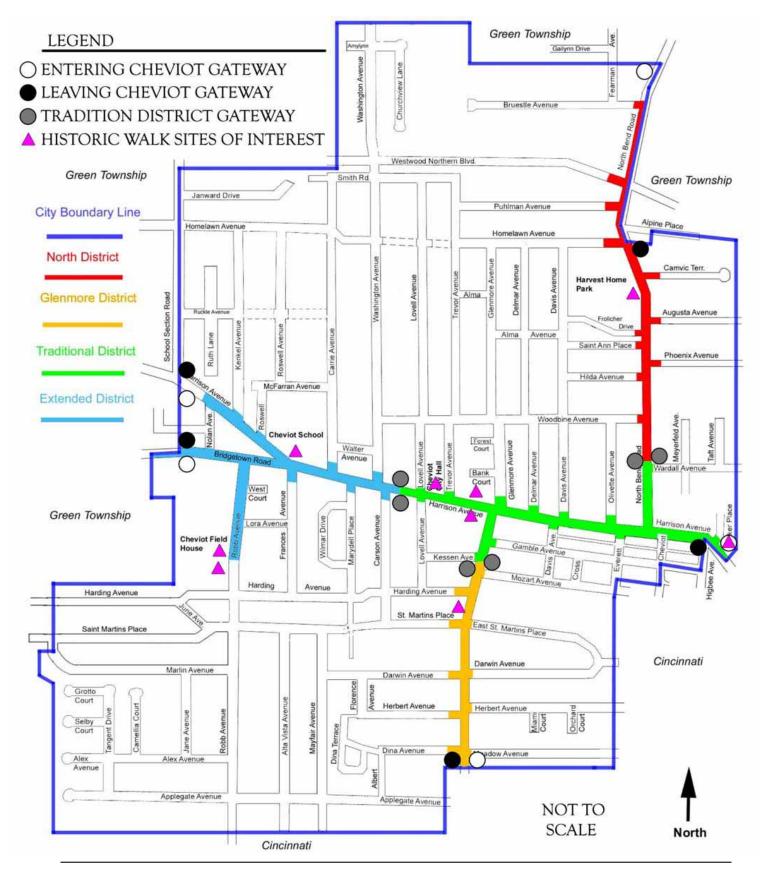
At-large – Kathleen S. Zech

Clerk of Council - Matthew D. McGowan

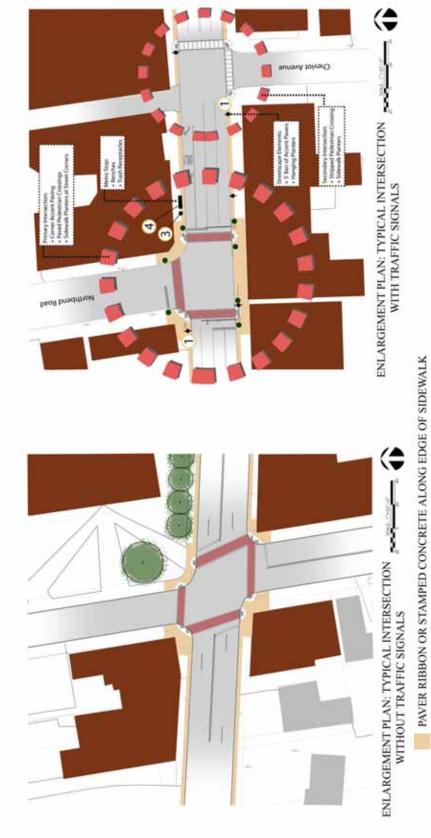
2008 Hamilton County Regional Planning Commission (HCRPC)

Caroline Statkus

Four Districts Plan



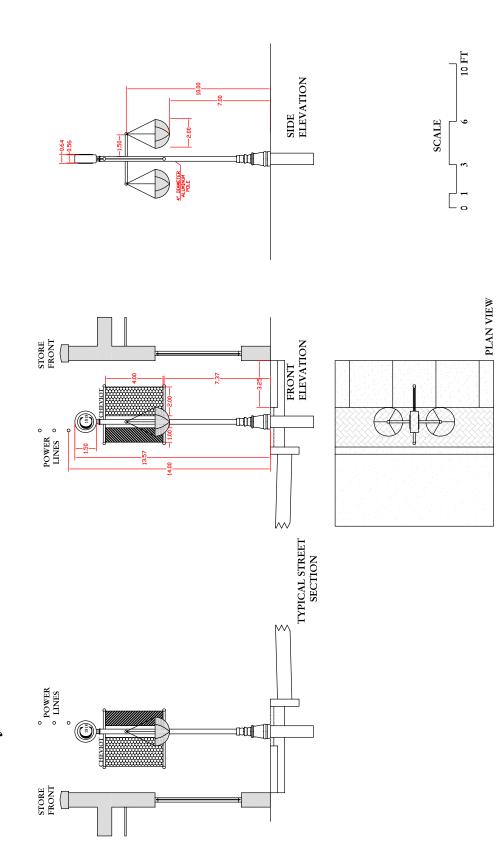
TYPICAL INTERSECTION ENLARGEMENTS



And Vision Associates / Land Vision

PAVER RIBBON OR STAMPED CONCRETE CROSSWALKS

District Gateways



Meisner + Associates / Land Vision

HAMILTON COUNTY, OHIO

Banners

Material: Vinyl or Metal

Color: Varies

Dimensions: 12" x 48", 24" x 48"

Quantity: 12" x 48" (16), 24" x 48" (Where Applicable)

Note: Replace existing. Additional Locations to be determined in field by

Architect.

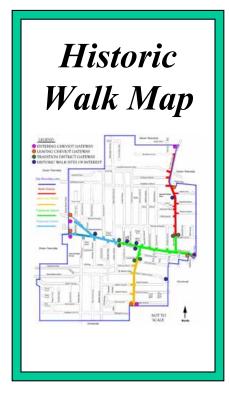


Information Boards

Street Signage



Historic Walk Map



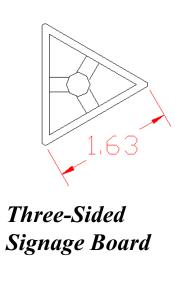
Historic Information

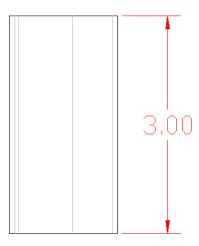


Street Side

Pedestrian Side

Pedestrian Side





Sites of Interest

- *Beech Flat Spring
- *Harvest Home Park
- *Civil War Cemetery
- *Old Cemetery
- *Cheviot School
- *Cheviot Field House
- *Public Library
- *St. Martin's Catholic Church.

Note: Other sites may he added to this list. The local Girl Scout Troop is also working on a walking tour map. There has also been talk of a map showcasing all the local watering holes.

HAMILTON COUNTY, OHIO

Street Signs

Manufacturer: Sternberg

Material: Steel

Color: Varies w/ White Lettering

Dimensions: Custom


Quantity: Where Applicable

Note: Replace existing and locate at

all intersections.



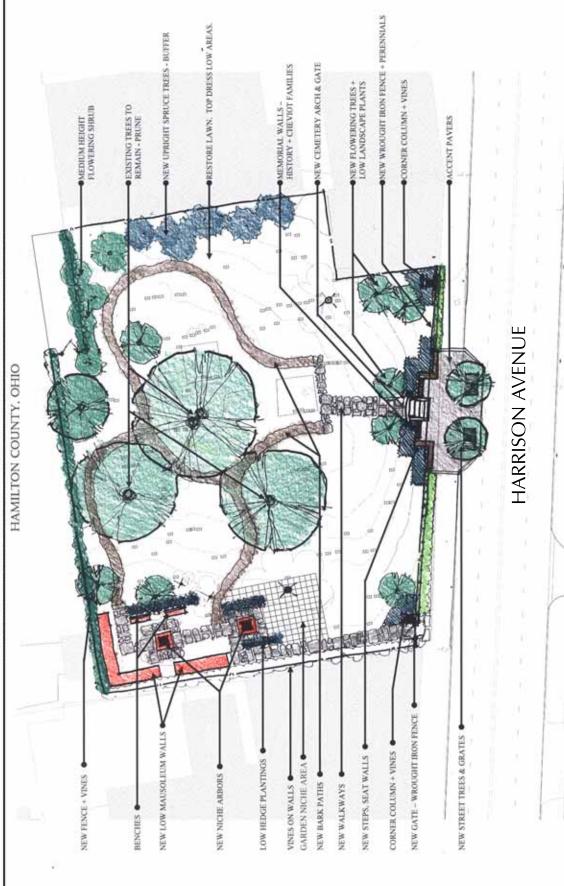








Glenmore Business District



Meisner + Associates / Land Vision

1) O'EVIOT CENETERY ENLANGEMENT RAN

CITY OF CHEVIOT **BUSINESS DISTRICT STREETSCAPE IMPROVEMENTS**

OPINION OF PROBABLE COST

		T	II		
ITEM	UNIT	QUANTITY	UNIT PRICE	MATERIAL COST	TOTAL COST
CEMETERY					400
Demolition			(100) (100)	5151 1151 1151 1151	#
Chain Link Fencing - Remove Front / Back	LS	1		\$ 3,000.00	35
Clearing / Pruning / Grubbing	LS	1 1	\$ 2,000.00	\$ 2,000.00	
New Construction		100	II\$ 50.00 I	\$ 9,000.00	*
Streetscape Fencing	LF.	180		\$ 9,000.00	
Gates	EA EA	2	\$ 6,250.00		
Entry Arch	LS	1	\$ 5,000.00		
Central Gateway Streetscape Furnishings	LS	illima		\$ -	
Arbors	EA EA	2		\$ # 20,000.00	
Columbarium Walls (Wall & Niche Inserts)	EA	3	\$ 25,000.00		
Niche Arbors (Wall & Niche Inserts)	EA EA	2	\$ 15,000.00		
Cemetery Plantings	EA	1	\$ 25,000.00		
Streetscape Plantings	LS	1	\$ 9,000.00	\$ 9,000.00	
Top Dressing / Seeding / Fertilizer / Lawn Restoration	LS	1	\$ 1,000.00		
		Al-Obs.	W. 4	******	\$ 199,000.00
With 20% Contingency					\$ 238,800.00
SITE FURNISHINGS					
Benches	EA	6	\$ 1,700.00	\$ 10,200.00	
Dura Art Stone Planters (Final locations to be determined.)	EA		s 1,700.00		
Trash Receptacles	EA	6	\$ 1,200.00		
Hanging Baskets	₽A	84	\$ 150.00		
Informational/Historical Panels	EA	27	\$ 1,100.00		
Tree Grates	EA	20	\$ 1,300.00		
Banners (Same as Existing - Locations to be determined.)	EA EA	24	\$ 200.00	\$ 4,800.00	
	467	490			\$ 131,300.00
		PARTITION OF A PARTIT	With	20% Contingency	\$ 157,560.00
POST TOP LIGHTS / SIGNAGE / BANNER POLES					
Main Gateway - 12' Post/Base + Banners + Information + Finial (East)	EA	9	\$ 6,200.00		
Main Gateway - 12' Post/Base + Banners + Finial	EA	9	\$ 4,700.00		
Main Gateway - 12' Post/Base + Banners + Basket + Finial	EA	6	\$ 5,500.00		
Main Gateway - 12' Post/Base + Banners + Signage + Basket + Finial	EA	6	\$ 7,000.00		
Banner Pole A - 12' Pole/Base + Banner + Basket + Finial	EA	20	\$ 4,700.00		
Banner Pole B - 12' Pole/Base + Banner + Finial	EA	2	\$ 3,900.00		
Banner Pole C - 12' Pole/Base + Parking Meters + Banner + Basket + Finial	EA EA	2	\$ 6,500.00		
Banner Pole D - 8' Pole/Base + Sign + Finial	EA	6	\$ 3,700.00		
Banner Pole E - 8' Pole/Base + Parking Meters + Finial	EA	20	\$ 3,300.00		
Bollard - 4' Pole/Base + Finial	EA	3 20	\$ 2,500.00 \$ 2,800.00		
Post Top Lights - 12' Post/Base	EA EA	50	\$ 2,800.00		
Street Signs	L EA	30	[] \$ 300.00 <u>[</u>	Ψ 45,000.00	\$ 484,600.00
	. 499		With	20% Contingency	\$ 581,520.00
SIDEWALK REPAIRS					HETHING WAS DIRECTED TO BOX
Demolition Concrete Curb (Appx)	LF	1000	\$ 8.00	\$ 8,000.00	
Concrete Curb (Appx) Concrete Sidewalk (Appx)	SF	18000	\$ 2.00		
Asphalt Pavement (Appx)	SY	5000	\$ 8.00		
Existing School Fencing	LS	1	\$ 2,000.00		1
New Construction	_,				1
Concrete Curb (Appx)	LF	1000	\$ 20.00		l
Concrete Walk (Appx)	SF	1000	\$ 7.00	\$ 7,000.00	
Unit Concrete Pavers (Appx)	SF	8000	\$ 15.00		
Street Repair - Asphalt (Appx)	SY	5000	\$ 9.00		
Street Crosswalk Pavers (Appx)	SF	4000	\$ 20.00		
New School Fencing	LF	425	\$ 50.00		[
New Armory Fencing	LF	700	\$ 50.00	\$ 35,000.00	ununimintetamenamamamamamamamamamamamamamamamamamam
					\$ 414,250.00
			With	20% Contingency	\$ 497,100.00
LANDSCAPING					
Street Trees (3" cal)	EA	50	\$ 700.00		l ·
Lawn Seeding / Repair	LS	11	\$ 8,000.00		1
Clearing / Pruning / Grubbing	LS	1	\$ 4,000.00		1
Park Plantings	LS	11	\$ 20,000.00	\$ 20,000.00	
					\$ 67,000.00
TOTAL \$ 1,296,150.00					
With 20% Contingency \$1,555,380.00					
					•
		TOTAL		\$1,555,380.00	

Prepared by Meisner * Associates / Land Vision Original: November 11, 2008 Updated: December 19, 2008 Revised: January 15, 2009 Revised: January 20, 2009

*All prices and quantities are estimated based on preliminary design criteria.

Prices and quantities subject to change based on refined design criteria.

These costs do not reflect work picked up in separate contracts - such as Signaling as Resurfacing Improvements.

